__Appendix C

i_

Emplacement Ecological Assessment





CLIENTS PEOPLE PERFORMANCE

LandCorp

Report for Hilltop/Emplacement Crescent Ecological assessment

June 2012



INFRASTRUCTURE | MINING & INDUSTRY | DEFENCE | PROPERTY & BUILDINGS | ENVIRONMENT



Contents

1.	Background			
	1.1 Project		1	
	1.2 Purpose of stu	dy	1	
	1.3 Scope of work	S	1	
	1.4 Limitations		2	
	1.5 Assumptions		2	
2.	Previous studies		3	
3.	Desktop investiga	ition	4	
	3.1 Conservation	significant species	4	
	3.2 Threatened an	d Priority Ecological Communities	4	
4.	Flora field survey		5	
	4.1 Vegetation and	d flora	5	
	4.2 Vegetation cor	ndition	5	
	4.3 Flora diversity		7	
	4.4 Threatened an	d Priority Ecological Communities	8	
	4.5 Weeds		8	
5.	Fauna field surve	у	10	
	5.1 Fauna habitat		10	
	5.2 Fauna diversit	y	10	
	5.3 Introduced spe	ecies	10	
6.	Conservation significant species			
	6.1 Conservation	significant flora species	11	
	6.2 Conservation	significant fauna species	12	
7.	Conclusion			
	7.1 Summary		8	
	7.2 Recommendat	ions	8	
8.	References		9	



Table Index

Table 1	Vegetation condition rating scale	6
Table 2	Summary of conservation significant flora species likely to or to possibly occur at the Project Site	12
Table 3	Summary of conservation significant terrestrial fauna species likely to or to possibly occur at the Project Site	14
Table 4	Department of Sustainability, Environment, Water, Population and Communities' Significant Impact Assessment	1
Table 5	Department of Sustainability, Environment, Water, Population and Communities Black Cockatoo risk referral table	4

Figure Index

Figure 1	Vegetation types and quadrat locations	11
Figure 2	Vegetation condition	11
Figure 3	Black cockatoo habitat	11

Appendices

- A Figures
- B Conservation codes
- C Flora
- D Fauna



1. Background

1.1 Project

The Cockburn Coast Area has been subject to various development pressures in recent times. This recent pressure is additional to the area's long history of industrial development including transport, agriculture and heavy industry. The City of Cockburn is planning the development of the Cockburn Coast Area, including the Hilltop/Emplacement Crescent Area (the Project Site) which is situated east of Cockburn Road and south of Emplacement Crescent in the City of Cockburn. The location of the Project Site is shown at Figure 1 (Appendix A).

1.2 Purpose of study

This report (The Cockburn Coast; Hilltop/Emplacement Crescent Ecological Assessment Report) has been commissioned by LandCorp as a technical study to support the Local Structure Plan. It has been conducted to provide information on the ecological attributes of the Hilltop/Emplacement Crescent Project Site and will assist in supporting the City of Cockburn Development Area Provisions for the Cockburn Coast Project. The work is also a requirement of the City of Cockburn prior to adoption of the Scheme Amendment No. 89 for final approval.

1.3 Scope of works

The scope of works for this study involved both desktop and field components, with results obtained to establish any known and potential ecological constraints to development. The assessment included the following:

- Review of previous assessments and surveys undertaken by GHD for LandCorp in the vicinity;
- Review of Federal and State databases for the potential presence of threatened and other conservation significant flora and fauna species and ecological communities on the Project Site;
- Site survey of the area resulting in vegetation mapping, significant tree assessment, flora list and fauna habitat assessment;
- Consideration of any potential risks as a result of the outcomes of the review and survey, and recommendations for potential next steps; and
- Mapping of relevant environmental constraints and provision of Project Site photographs.

The field component consisted of a Level 2 flora and Level 1 fauna survey of the Hilltop/Emplacement Crescent Project Site and aimed to satisfy all scoping requirements documented within the request for tender. The survey was undertaken in accordance with:

- Environmental Protection Authority (EPA) guidelines for flora surveys as outlined in Guidance Statement No. 51 Terrestrial Flora and Vegetation Surveys for Environmental Impact Assessment in Western Australia (EPA, 2004a);
- EPA Guidelines for Terrestrial Biological Surveys as an Element of Biodiversity Protection, Position Statement No. 3 (EPA, 2002); and
- EPA Assessment of Environmental Factors for Terrestrial Fauna Surveys for Environmental Impact Assessment in Western Australia. Guidance Statement No. 56 (EPA, 2004b).

61/28212/122831



1.4 Limitations

This Report: has been prepared by GHD for LandCorp and may only be used and relied on by LandCorp for the purpose agreed between GHD and LandCorp as set out in section 1.2 of this Report.

GHD otherwise disclaims responsibility to any person other than LandCorp arising in connection with this Report. GHD also excludes implied warranties and conditions, to the extent legally permissible.

The services undertaken by GHD in connection with preparing this Report were limited to those specifically detailed in the Report and are subject to the scope limitations set out in the Report.

The opinions, conclusions and any recommendations in this Report are based on conditions encountered and information reviewed at the date of preparation of the Report. GHD has no responsibility or obligation to update this Report to account for events or changes occurring subsequent to the date that the Report was prepared.

The opinions, conclusions and any recommendations in this Report are based on assumptions made by GHD described in this Report (section 1.5). GHD disclaims liability arising from any of the assumptions being incorrect.

GHD has prepared this Report on the basis of information provided by LandCorp and Government authorities, which GHD has not independently verified or checked beyond the agreed scope of work. GHD does not accept liability in connection with such unverified information, including errors and omissions in the Report which were caused by errors or omissions in that information.

The opinions, conclusions and any recommendations in this Report are based on information obtained from, and testing undertaken at or in connection with, specific sample points. Site conditions at other parts of the Project Site may be different from the Project Site conditions found at the specific sample points. Investigations undertaken in respect of this Report are constrained by the particular Project Site conditions, such as the location of buildings, services and vegetation. As a result, not all relevant Project Site features and conditions may have been identified in this Report.

Site conditions (including the presence of hazardous substances, Project Site contamination, species and communities of conservation significance) may change after the date of this Report. GHD does not accept responsibility arising from, or in connection with, any change to the Project Site conditions. GHD is also not responsible for updating this Report if the Project Site conditions change.

Due to the low likelihood of any Department of Environment and Conservation (DEC)-listed plant species being present on the Project Site, data for significant flora was accessed from free, publicly available databases, rather than through a specific request for data through DEC, which can take up to 4 weeks to be provided.

1.5 Assumptions

The assessment is based on the Project Site footprints provided by LandCorp in the Project brief and shown in Plate 1 and Figure 1, Appendix A. Any changes to the Project Site or scope, outside the description provided above, are outside the scope of this assessment.

GHD has relied upon external data, namely publicly available databases, to identify species previously recorded in the area. The accuracy of this data lies with the provider, not with GHD.



2. Previous studies

Previous assessments of the wider Cockburn Coast area for LandCorp conducted by GHD in December 2009 (Cockburn Coast) (GHD, 2009) and March 2012 (Robb Jetty) (GHD, 2012) reported limited environmental constraints. The eastern area of the 2009 Project Site is immediately adjacent to the Hilltop/Emplacement Crescent Project site; the western area is immediately adjacent to the 2012 Project Site.

The 2012 Project Site reported no ecological aspects that required further investigation, nor was referral to the DSEWPaC required. Management of the three Declared Weeds and the retention of three Moreton Bay Fig trees growing in association with the Robb Jetty Chimney were recommended.

The 2009 Project Site was assessed as at variance with two of the ten clearing principles because parts of the vegetation were regarded as potential Black Cockatoo feeding habitat. PATN (statistical) analysis of the flora quadrat data from that study did not align any of the flora quadrats with Threatened or Priority Ecological Communities that may be present in the vicinity of the Project Site. The majority of the vegetation in the 2009 survey area was reported to be in completely degraded or degraded condition. Two specially protected fauna species were recorded utilising the Project Site during the 2009 study; Carnaby's Cockatoo (*Calyptorhynchus latirostris*) and the priority three skink *Lerista lineata*. The 2009 study also recorded the presence of *Lomandra maritima* which indicates the Project Site may be used by the threatened Graceful Sunmoth (*Synemon gratiosa*), and a targeted survey was recommended. A Graceful Sunmoth survey was undertaken in March 2011 in areas of likely habitat.



3. Desktop investigation

3.1 Conservation significant species

Desktop reviews for the Hilltop/Emplacement Crescent Project Site were conducted using the Department of Sustainability, Environment, Water, People and Community (DSEWPaC) *Environmental Protection and Biodiversity Conservation Act 1999* (EPBC Act) and DEC NatureMap databases for the potential presence of conservation significant flora and fauna. These reviews revealed:

- Twenty-six conservation significant flora species have been previously reported within 10 km of the Project Site; and
- Thirty-nine conservation significant terrestrial fauna species have been previously reported within 10 km of the Project Site.

These species are shown at Appendices C and D.

3.2 Threatened and Priority Ecological Communities

Ecological communities are defined as naturally occurring biological assemblages that occur in a particular type of habitat (English & Blythe, 1997). Threatened Ecological Communities (TECs) are ecological communities that have been assessed and assigned to one of four categories related to the status of the threat to the community i.e. Presumed Totally Destroyed, Critically Endangered, Endangered and Vulnerable.

TECs are listed under both State and Federal legislation; Federally-listed TECs are protected under the EBPC Act administered by the DSEWPaC. DEC maintains a list of TECs for Western Australia; some of these TECs are also protected under the EPBC Act.

DEC also maintains a Priority Ecological Community (PEC) List. PECs are not listed under any formal Federal or State legislation but are considered by DEC as important as whole ecosystems (including their processes and communities). Priorities 1, 2 and 3 PECs are ecological communities that are adequately known; are rare but not threatened, or meet criteria for Near Threatened. PECs that have been recently removed from the threatened list are placed in Priority 4. These ecological communities require regular monitoring. Conservation Dependent ecological communities are placed in Priority 5.

Further information on the conservation codes is provided in Appendix B.

A desktop review of the DEC NatureMap database for the potential presence of TECs and PECs within 5 km of the Project Site identified five occurrences of a TEC. This TEC is most likely Floristic Community Type (FCT) 30c (*Callitris preissii* (or *Melaleuca lanceolata*) forests and woodlands, Swan Coastal Plain), listed by the State as Vulnerable (Appendix C). No Federally-listed TECs were identified in the EPBC Act Protected Matters Search (Appendix C).



4. Flora field survey

4.1 Vegetation and flora

The flora and vegetation of the Project Site was assessed using quadrat and opportunistic sampling methodologies on 16 May 2012. The location of the assessment points (quadrats and photo points) are shown in Figure 1 (Appendix A). Field surveys were undertaken with regard to the EPA Guidance Statement No. 51, Terrestrial Flora and Vegetation Surveys for Environmental Impact Assessment in Western Australia and included a representative number of quadrats located in each vegetation type. Quadrat sampling sites were an area of 10 m × 10 m and the position of each quadrat was recorded using a GPS unit. In addition to quadrat sampling, opportunistic sampling was conducted throughout the Project Site to provide more thorough spatial coverage. Eight quadrats (Appendix C) were sampled, with the following five vegetation types (Figure 1, Appendix A) identified by means of a combination of aerial photography, topographical features and field observation:

- VT1 Shrubland of *Melaleuca huegelii* and *Banksia sessilis* var. *cygnorum* over *Templetonia retusa* and *Grevillea preissii* subsp. *preissii* over weed-dominated understorey;
- **VT2** Open Shrubland of *Acacia rostellifera*, *Banksia sessilis* var. *cygnorum* and *Templetonia retusa* with **Leptospermum laevigatum* over a weed-dominated understorey;
- VT3 Cleared area now dominated by weed grassland;
- **VT5** Tall Shrubland of *Melaleuca huegelii*, *Acacia rostellifera* and *Banksia sessilis* var. *cygnorum* over *Spyridium globulosum* over a weed-dominated understorey; and
- **VT7** Very Open Shrubland of **Leptospermum laevigatum* over a weed-dominated understorey.

These vegetation types are matched to the vegetation types described in the Cockburn Coast Supplementary Flora and Fauna Assessment (GHD, 2009).

Where field identification of plant taxa was not possible, specimens were collected in a systematic manner and then later identified at the West Australian Herbarium by comparison with the reference collection and use of taxonomic identification methods.

4.2 Vegetation condition

The vegetation condition of the Project Site was assessed using the vegetation condition rating scale developed by Keighery (1994) that recognises the intactness of vegetation, which is defined by the following:

- Completeness of structural levels;
- Extent of weed invasion;
- Historical disturbance from tracks and other clearing or dumping; and
- The potential for natural or assisted regeneration.

The scale, therefore, consists of six rating levels as outlined in Table 1.



Table 1 Vegetation condition rating scale

Vegetation condition rating	Vegetation condition	Description
1	Pristine or nearly so	No obvious signs of disturbance.
2	Excellent	Vegetation structure intact, disturbance affecting individual species, and weeds are non-aggressive species.
3	Very Good	Vegetation structure altered, obvious signs of disturbance.
4	Good	Vegetation structure significantly altered by very obvious signs of multiple disturbances retains basic vegetation structure or ability to regenerate it.
5	Degraded	Basic vegetation structure severely impacted by disturbance. Scope for regeneration but not in a state approaching good condition without intensive management.
6	Completely Degraded	The structure of the vegetation is no longer intact and the area is completely or almost without native species.

(Keighery, 1994)

The vegetation condition of the Project Site ranges from *Completely Degraded* to *Very Good–Good* with the majority *Completely Degraded* where clearing and infrastructure developments have resulted in a complete modification of the vegetation in the southern and middle sections of the Project Site (Plates 1, 2 and 5). Densely vegetated areas of the Project Site were generally in *Very Good–Good* condition with the extensive presence of the aggressive weed, bridal creeper (**Asparagus asparagoides*) (see section 4.5 for details). The northern extent of the Project Site has been recently burned (Plates 3 and 4). Vegetation condition mapping is provided in Figure 2 (Appendix A).





Plate 1 Completely Degraded vegetation condition (Photo Point 2)



Plate 3 Recently burned vegetation (Photo Point 6)



Plate 2 Completely Degraded vegetation condition (Photo Point 5)



Plate 4

Recently burned vegetation (Photo Point 6)



Plate 5 Completely Degraded vegetation condition (Photo Point 5)

4.3 Flora diversity

Desktop searches identified 900 species having been recorded within 10 km of the Project Site. A total of 55 plant taxa (including subspecies and varieties) representing 29 families and 46 plant genera were



recorded in the survey area. This total is comprised of 28 native species and 27 introduced (exotic) and planted species. A flora species list is provided in Appendix C.

Dominant families recorded from the Project Site were:

- Myrtaceae 11 taxa; and
- Fabaceae seven taxa.

The majority of the Project Site is dominated by introduced species, including coast teatree (**Leptospermum laevigatum*) and castor oil plant (**Ricinus communis*). As the survey was undertaken in autumn (instead of spring, which is recommended), many herb species and annual weedy grasses were not present or unidentifiable.

4.4 Threatened and Priority Ecological Communities

Although vegetation types identified in previous surveys by GHD (2009 and 2012) did not appear to align with any TECs or PECs, vegetation type VT1 appears to share some species with FCT 26a (*Melaleuca huegelii – Melaleuca acerosa* [currently *M. systena*] shrublands on limestone ridges), which is a DEC-listed TEC; a vegetation survey in spring (when annual species are present) would be required to confirm this.

4.5 Weeds

A total of 27 introduced (exotic) species were recorded during the survey. One species (bridal creeper) is listed as a Declared Plant under Section 37 of the *Agricultural and Related Resources Protection Act 1976 (WA)* and as a Weed of National Significance (WoNS) by the Australian Government. "The WoNS program coordinates the national effort against 20 of Australia's worst invasive plants. These weeds have degraded large portions of Australia's natural and productive landscape and require action at a national level to reduce their impacts" (Australian Weeds Committee, 2010).

4.5.1 Bridal creeper (*Asparagus asparagoides) – Declared (Priority 1) and WoNS

According to Agriculture & Resource Management Council of Australia & New Zealand, Australian & New Zealand Environment & Conservation Council and Forestry Ministers (2000), "bridal creeper is a South African vine that smothers native plants in many areas of southern Australia. It forms a thick mat of underground tubers, impeding root growth of native plants and preventing seedling establishment. Seed dispersal by birds has enabled rapid spread within and between remnant native vegetation and bridal creeper now poses a major threat to biodiversity and conservation in Australia's temperate natural ecosystems. It is widespread in Western Australia, South Australia and Victoria and is spreading in New South Wales and Tasmania. Unless effective and efficient management is implemented and maintained, rare or threatened plant species are at risk of extinction and the Aboriginal, tourism and recreational uses of native vegetation will significantly decline. Significant progress has been made on control techniques for bridal creeper, including the use of herbicides and biological control. There is a strong need to implement these techniques in a coordinated and sustained manner on a large scale against the weed".

Bridal creeper is listed as a Declared Plant (Priority 1 for the whole of the state which prohibits movement of plants or their seeds within the State; prohibits the movement of contaminated machinery and produce including livestock and fodder) and a WoNS (Australian Weeds Committee, 2004).

61/28212/122831

Hilltop/Emplacement Crescent Ecological assessment



Bridal creeper was found extensively across the Project Site, predominantly in dense remnant vegetation.



5. Fauna field survey

The fauna assessment was consistent with a Level 1 assessment (reconnaissance survey) in accordance with Terrestrial Fauna Surveys for Environmental Impact Assessment in Western Australia – Guidance Statement No. 56.

The fauna assessment undertaken was a reconnaissance survey only and thus only sampled those species that can be easily seen, heard or have distinctive signs, such as tracks, scats, diggings etc. Many cryptic and nocturnal species cannot be identified during a reconnaissance survey

5.1 Fauna habitat

The fauna habitat types at the Project Site are closely aligned with the five vegetation types and vegetation conditions identified (reported in sections 4.1 and 4.2, respectively).

The Project Site would provide habitat for assembles of small reptiles, some birds species and small ground mammals, though the mammals are all likely to be introduced taxa (such as rabbits and cats). The presence of housing, industrial areas and roads reduces the habitat values of the Project Site. The value of the Project Site as Black Cockatoo habitat is discussed further in detail in section 6.2.

5.2 Fauna diversity

Twenty-two fauna species were recorded during the field survey on the 16 May 2012 including 16 native and six introduced species; these are listed in Appendix D. Two migratory species were recorded; the Black-faced Cuckoo-shrike and Black shouldered Kite; however, these species are widespread and the Project Site is not considered to constitute significant habitat for them. One conservation significant fauna species, Carnaby's Black Cockatoo (*Calyptorhynchus latirostris*), was recorded during the field survey.

5.3 Introduced species

Six introduced species were observed during the field assessment. These included the European rabbit, cat, domesticated dog, horse, pigeon and rainbow lorikeet. These species are commonly recorded in developed areas throughout the Perth metropolitan area. The presence of the domesticated dog and horse provide evidence that the Project Site is used for recreational activities.



6. Conservation significant species

6.1 Conservation significant flora species

Species of significant flora are protected under both Federal and State legislation. Any activities that are deemed to have a significant impact on species that are recognised by the EPBC Act, and/or the *Wildlife Conservation Act 1950* (WC Act) can warrant referral to the DSEWPaC and/or the EPA.

In Western Australia, DEC also maintains a list of Priority Listed Flora species. Conservation codes for Priority species are assigned by DEC to define the level of conservation significance. Priority species are not currently protected under the WC Act. For the purposes of this assessment, all species listed under the EPBC Act, WC Act and DEC Priority species are considered conservation significant. Further information on the conservation codes relevant to this report is provided in Appendix B.

Desktop identifications identified 27 species of conservation significance as potentially occurring within 10 km of the Project Site (Appendix C). No species of conservation significance were recorded during the GHD field assessment.

6.1.1 Likelihood of occurrence assessment

A likelihood of occurrence assessment of conservation significant species identified (based on the range, habitat requirements and previous records of the species) (Appendix C) determined that nine species (one EPBC Act- and WC Act-listed and eight DEC-listed) are likely to or could possibly occur at the Project Site. Due to a lack of habitat information available, a further six species have the potential to occur at the Project Site (Table 2).

The Threatened species, *Caladenia huegelii*, could potentially occur at the Project Site, but is only present and identifiable during a few weeks in spring. This species generally occurs in *Banksia* woodland, and the habitat at the Project Site is marginal for this species.



Table 2Summary of conservation significant flora species likely to or to possibly occur at the
Project Site

Species		;	Likelihood of
	State	Federal	occurrence
Austrostipa mundula	P2		Unknown
Beyeria cinerea subsp. cinerea	P3		Unknown
Caladenia huegelii	т	E	Possible
King Spider-orchid, Grand Spider-orchid, Rusty Spider- orchid			
Dampiera triloba	P1		Unknown
Dodonaea hackettiana	P4		Likely
Hackett's Hopbush			
Grevillea olivacea	P4		Likely
Olive Grevillea			
Grevillea thelemanniana subsp. thelemanniana	P4		Unknown
Spider Net Grevillea			
Hibbertia spicata subsp. leptotheca	P3		Likely
Jacksonia gracillima	P3		Unknown
Jacksonia sericea	P4		Likely
Waldjumi			
Microtis quadrata	P4		Unknown
Phlebocarya pilosissima subsp. pilosissima	P3		Possible
Pimelea calcicola	P3		Likely
Stylidium maritimum	P3		Likely
Thelymitra variegata	P3		Possible
Queen of Sheba			

Conservation codes are available in Appendix B.

6.2 Conservation significant fauna species

The Federal conservation level of fauna species and their significance status is assessed under the EPBC Act. The significance levels for fauna used in the EPBC Act are those recommended by the International Union for the Conservation of Nature and Natural Resources (IUCN).



The State conservation level of fauna species and their significance status is assessed under State the *Wildlife Conservation Act 1950* (WC Act) (*Wildlife Conservation (Specially Protected Fauna) Notice 2010(2)*). The WC Act uses a set of Schedules but also classifies species using some of the IUCN categories. Schedule 3 fauna species are those which are "subject to an agreement between the Government of Australia and the Governments of Japan, China and the Republic of Korea relating to the protection of migratory birds, are declared to be fauna that is in need of special protection" (Government of Western Australia, 2010)

Additionally, in Western Australia, DEC produces a supplementary list of Priority Fauna, these being species that are not considered Threatened under the WC Act but for which the Department feels there is a cause for concern. These species have no special legislative protection, but their presence would normally be considered relevant to an assessment of the conservation status of an area. Such taxa need further survey and evaluation of conservation status before consideration can be given to declaration as threatened fauna.

Desktop investigations identified 39 species of conservation significance as potentially occurring within 10 km of the Project Site (Appendix D). The EPBC Act-listed Carnaby's Black Cockatoo (*Calyptorhynchus latirostris*) was observed feeding on *Banksia sessilis* within the Project Site (Plate 6). In addition, two conservation significant fauna species are considered to possibly occur in the Project Site:

- Calyptorhynchus banksii naso (Forest Red-tailed Black Cockatoo)
- Calyptorhynchus baudinii (Baudin's Black Cockatoo)



Plate 6

6 Carnaby's Cockatoo foraging on Banksia sessilis within the Project Site

6.2.1 Likelihood of occurrence

A likelihood of occurrence assessment of conservation significant species identified (based on the range, habitat requirements and previous records of the species) (Appendix D) determined that eight species (four EPBC Act-listed, five WC Act-listed and four Priority species) are likely to or could possibly occur at the Project Site (Table 3).

61/28212/122831

Hilltop/Emplacement Crescent Ecological assessment



Reports of conservation significant marine fauna species were generated by desktop investigations as the Project Site is within 1 km of the coastline; however, these species do not occur within the project Site as it does not have marine habitat.

The presence of EPBC Act-listed species and their habitat may trigger referral of the Project to the DSEWPaC, while those with State protection may trigger referral of the Project to the EPA.

Table 3	Summary of conservation significant terrestrial fauna species likely to or to possibly
	occur at the Project Site

Species	Status		Likelihood of
	State	Federal	occurrence
Birds			
Calyptorhynchus banksii naso	Threatened	Vulnerable	Likely
Forest Red-tailed Black-Cockatoo			
Calyptorhynchus baudinii	Threatened	Vulnerable	Likely
Baudin's Cockatoo			
Calyptorhynchus latirostris	Threatened	Endangered	Known
Carnaby's Black-Cockatoo, Short-billed Black- Cockatoo			
Insects			
Leioproctus contrarius	P3		Possible
Вее			
Hylaeus globuliferus	P3		Possible
Вее			
Synemon gratiosa	Threatened	Endangered	Possible
Graceful Sun Moth			
Reptiles			
Lerista lineata	P3		Possible
Skink			
Morelia spilota subsp. imbricate	S		Possible
Carpet Python			
Neelaps calonotos	P3		Possible
Black-striped Snake			

Conservation codes are available in Appendix B.



6.2.2 Black cockatoos

There are three species of Black cockatoo that occur on the Swan Coastal Plain (potentially including the Project Site):

- Calyptorhynchus latirostris (Carnaby's Black Cockatoo) is listed as Endangered by the EPBC Act and Threatened by the WC Act. This species has previously been recorded within 5 km of the Project Site, and was recorded during the field survey;
- Calyptorhynchus baudinii (Baudin's Black Cockatoo) is listed as Vulnerable by the EPBC Act and Threatened by the WC Act. This species has been recorded within 5 km of the Project Site; and
- Calyptorhynchus banksii naso (Forest Red-tailed Black Cockatoo) is listed as Vulnerable by the EPBC Act. This species has been recorded within 5 km of the Project Site.

Foraging

These cockatoo species are known to feed on *Banksia* and *Eucalyptus* species, both of which were identified at the Project Site (DSEWPaC, 2011; Groom, 2011). The *Banksia sessilis* present throughout the Project Site would provide potential foraging habitat for Black Cockatoo species, and is a high value foraging species for Carnaby's Black Cockatoo (Groom, 2011). Three of the vegetation types within the Project Site (a total area of 2.96 ha) contain *Banksia sessilis* (Figure 3, Appendix A). The majority of this area is located on the limestone outcrop area in the east of the Project Site, and within the fenced area which was not accessed. Only a small amount of the foraging habitat falls within Lot 31 and 32. Black Cockatoos are also known to opportunistically use a wide variety of plant taxa as food resources; therefore all vegetation within the Project Site was generally assessed for signs of use by Black Cockatoos for foraging, with Carnaby's Black Cockatoo being observed feeding on *Banksia sessilis* (Plate 6) and chew marks found on *Banksia sessilis* branches.

Roosting

Baudin's and Carnaby's Black Cockatoos generally roost in or near riparian environments, or permanent water sources, in *Eucalyptus* species; Forest Red-tailed Black Cockatoos generally roost in tall Jarrah (*Eucalytpus marginata*) or Marri (*Corymbia calophylla*) trees within or on the edges of forests (DSEWPaC, 2011). As the Project Site is not situated within a riparian environment or forest, it is unlikely that the area is used by Black Cockatoo species for roosting. However, there is one Carnaby's Cockatoo known roosting site located less than 1 km south of the Project Site, within Manning Park (Department of Planning, 2011). Therefore, the Project Site is likely to provide a habitat linkage between other foraging and roosting sites.

Breeding

Trees with potential nesting qualities are Tuart (*Eucalyptus gomphocephala*), Wandoo (*Eucalyptus wandoo*), Jarrah and Marri with a diameter at breast height (DBH) of greater than 500 mm. Trees of this size are considered to have nesting potential now, or will develop hollows within 100 years. One Tuart tree with a DBH greater than 500 mm was recorded during this field survey. This Tuart tree was located on the western edge of the site near Cockburn road (at 383103 mE, 6449183 mN); this tree is mapped on Figure 3 (Appendix A) and shown in Plate 7. There was, however, no evidence that the Project Site was being used by Black Cockatoos for breeding.





Plate 7 Significant habitat tree – Tuart (*Eucalyptus gomphocephala*) Photo Point 4

6.2.3 Assessing Impact on Black Cockatoos

Significant Impact Guidelines

The *Matters of National Environmental Significance – Significant Impact Guidelines 1.1* (DSEWPaC, 2009) provide guidance on whether or not any person should submit a referral to DSWEPaC for assessment under the EPBC Act. Under these guidelines a 'significant impact' is defined an impact which is important, notable, or of consequence, having regard to its context or intensity. For this significant impact to be considered 'likely' that impact on the environment has a real, or not remote chance or possibility of happening (DSEWPaC, 2009).

Following these guidelines, clearing of the Project Site has the potential for impact on matters of national environmental significance due the presence of Black Cockatoo foraging habitat. In order to assess whether clearing of the Project Site is likely to have a significant impact, the 'significant impact criteria' were used. Carnaby's Black Cockatoo is listed as *Endangered* by the EPBC Act and Baudin's Black Cockatoo and Forest Red-tailed Black Cockatoo are listed as *Vulnerable* by the EPBC Act, and therefore the criteria for both *Endangered* and *Vulnerable* species were used. Clearing of the Project Site is likely to have a significant impact on Black Cockatoos if there is a real chance or possibility that it will meet any of the significant impact criteria. A summary of the significant impact assessment of clearing the Project Site is provided in Table 4.

Outcome

Clearing of the Project Site is unlikely to have a **significant** impact as a result of clearing 2.96 ha of high quality foraging Black Cockatoo habitat (Table 4)

It should be noted, however, that there is no defined measure or threshold within the Significant Impact Guidelines to assess whether clearing the 2.96 ha would be considered significant. Therefore, the assessment of this significance took into account the broader regional context. This regional context is included in Table 4 and is discussed further below.



Table 4 Department of Sustainability, Environment, Water, Population and Communities' Significant Impact Assessment

Significant Impact Criteria		Project assessment
Endangered species	Vulnerable species	
Lead to a long-term decrease in the size of a population	Lead to a long-term decrease in the size of an important population of a species	Clearing the Project Site is unlikely meet this criteria for a significant impact.
Reduce the area of occupancy of the species	Reduce the area of occupancy of an important population	Clearing the Project Site is unlikely meet this criteria for a significant impact.
Fragment an existing population into two or more populations	Fragment an existing important population into two or more populations	Clearing the Project Site is unlikely meet this criteria for a significant impact.



Significant Impact Criteria Endangered species Vulnerable species		Project assessment	
Adversely affect habitat critical to the survival of a species	Adversely affect habitat critical to the survival of a species	Habitat critical to the survival of a species is defined in the guidelines as 'areas that are necessary for activities such as foraging, breeding, roosting, or dispersal'.	
		Only one potential nesting tree was recorded within the Project Site. Clearing of this tree is unlikely to adversely affect Black Cockatoo potential breeding habitat.	
		There is 2.96 ha of high quality Black Cockatoo foraging habitat (<i>Banksia sessilis</i> woodland) present within the Project Site. Clearing of the Project Site will adversely affect this foraging habitat.	
		The 2.96 ha of high quality foraging habitat is connected to a larger strip of bushland including Manning Park, which provides foraging habitat for Black Cockatoos. The Project Site has also been mapped by the Department of Planning as potential feeding vegetation for Carnaby's Black Cockatoo on the Swan Coastal Plain (Department of Planning, 2011). Therefore, while the majority of the Project Site is degraded and borders developed areas, due to its linkage to other foraging habitat the 2.96 ha extends the available protected habitat in Beeliar Regional Park.	
		Clearing the 2.96 ha will have an impact on the species' regional feeding resources, but it is unlikely to be critical in terms of the species long term survival.	
		The majority of the foraging habitat is located on the limestone outcrop area in the east of the Project Site, and within a fenced industrial area. It is recommended that clearing of the habitat in these areas be minimized or avoided if possible.	
Disrupt the breeding cycle of a population	Disrupt the breeding cycle of an important population	Clearing the Project Site is unlikely meet this criteria for a significant impact.	
Modify, destroy, remove, isolate or decrease the availability or quality of habitat to the extent that the species is likely to decline	Modify, destroy, remove or isolate or decrease the availability or quality of habitat to the extent that the species is likely to decline	Clearing the Project Site is unlikely meet this criteria for a significant impact.	



Significant Impact Criteria		Project assessment
Endangered species	Vulnerable species	
Result in invasive species that are harmful to a critically endangered or endangered species becoming established in the endangered or critically endangered species' habitat	Result in invasive species that are harmful to a vulnerable species becoming established in the vulnerable species' habitat	Clearing the Project Site is unlikely meet this criteria for a significant impact.
Introduce disease that may cause the species to decline	Introduce disease that may cause the species to decline	Clearing the Project Site is unlikely meet this criteria for a significant impact.
Interfere with the recovery of the species.	Interfere substantially with the recovery of the species	Clearing the Project Site is unlikely meet this criteria for a significant impact.



Draft Federal referral guidelines

In late 2011, DSEWPaC released draft referral guidelines for the assessment of projects for potential impacts on Black Cockatoos (DSEWPaC, 2011). These draft guidelines are for all Black Cockatoo species, and do not provide information relative to particular areas of the State, but provide information to decide whether a project may trigger referral.

Within these draft guidelines, DSEWPaC provides a risk table that gives guidance on what it views as risks/impacts to Black Cockatoos that will trigger referral (Table 5). Risk is broken into three categories, high, uncertain and low, and primarily focuses on breeding, feeding and roosting areas as well as indirect impacts. If there is uncertainty with regard to risks on Black Cockatoos then the DSEWPaC recommends referring the project or contacting the DSEWPaC to ensure legal certainty.

It is important to note, however, that the referral guidelines used in this assessment are in the draft phase and are open to interpretation; referral may not be required unless ensuring legal certainty is required. If there is uncertainty in regards to risks on Black Cockatoos then the DSEWPaC recommends referring the project or contacting the Department to ensure legal certainty.

Outcome

Clearing of the Project Site may trigger referral to DSEWPaC due to there being greater than 1 ha of foraging habitat (*Banksia sessilis* Shrubland) within the Project Site (Table 5).

Table 5Department of Sustainability, Environment, Water, Population and CommunitiesBlack Cockatoo risk referral table

Risk type	Referral trigger		
High risk of significant impacts: referral to DSE	NPaC recommended		
Clearing of any known nesting tree.	Referral is not triggered; there are no known breeding trees within the Project Site.		
Clearing of any part or degradation of breeding habitat in a woodland or forest within a species' known breeding range.	Referral is not triggered		
Clearing of more than 1 ha of quality foraging habitat.	Referral is triggered. There is more than 1 ha of high quality foraging habitat (<i>Banksia sessilis</i> woodland – 2.96 ha) present within the Project Site.		
Creating a gap or greater than 4 km between patches of Black Cockatoo habitat (breeding, foraging or roosting).	Referral is not triggered		
Clearing or degradation (including pruning of top canopy) of a known roosting site.	Referral is not triggered		
Uncertainty: referral recommended or contact the DSEWPaC			
Degradation (such as through altered hydrology or fire regimes) of more than 1 ha of foraging habitat. Significance will depend on the level and extent of degradation and the quality of the habitat.	Referral should be sought for legal certainty as there is 2.96 ha of foraging habitat present within the Project Site. This potential foraging habitat varies from <i>Good</i> to <i>Degraded</i> condition.		



Risk type	Referral trigger		
Clearing or disturbance in areas surrounding Black Cockatoo habitat that has the potential to degrade habitat through introduction of invasive species, edge effect, hydrological changes, increase human visitation or fire.	Referral is not triggered as the site is already disturbed and fragmented within the industrial and urban environment.		
Actions that do not directly affect the listed species but that have the potential for indirect impacts such as increasing competitors for nest hollows.	Referral is not triggered		
Actions with the potential to introduce known plant diseases such as <i>Phytophthora</i> spp.	Referral is not triggered: given the highly fragmented nature of the surrounding environment, plant diseases are likely to be present within the site. <i>Phytophthora</i> spp. is known to widely occur on the Swan Coastal Plain and is potentially present at the site.		
Low risk of significant impacts: referral may not be required but may refer to DSEWPaC for legal certainty			
Actions that do not affect Black Cockatoo habitat or individuals.	Not applicable		
Actions whose impacts occur outside the modelled distribution of the three Black Cockatoos.	Not applicable		

Regional context

The Project site is located on the Swan Coastal Plain, which is considered to be important to Black Cockatoos (Department of Planning, 2012). The Swan Coastal Plain becomes an important feeding ground for Carnaby's Black Cockatoo at the end of the breeding season as large flocks of this species migrate towards coastal areas. Between late summer and winter, woodlands in these higher rainfall areas are the main feeding habitat for these species (Department of Planning, 2012). The Swan Coastal Plain is also considered to be important as a feeding ground for the Forest Red-tailed Black Cockatoo.

The area of Black Cockatoo foraging habitat within the Project Site is 2.96 ha, which is a relatively small area compared to nearby reserves and Bush Forever sites which could be utilised by Black Cockatoos. These reserves and sites are summarised below.

Regional reserves

There are several conservation reserves within close proximity to the Project Site, including Beeliar Regional Park (Bibra Lake, Manning Park and Thomsons Lake), Yangebup Lake Reserve and Lake Coogee Reserve.

Bush Forever

The Bush Forever Strategy is a 10 year strategic plan which formally commenced in 2000 to protect approximately 51 200 ha of regionally significant bushland within approximately 290 Bush Forever Sites. This strategy represents, where achievable, a target of at least 10% of each of the original 26 vegetation



complexes of the Swan Coastal Plain portion of the Perth Metropolitan Region (The Government of Western Australia, 2000).

The Project Site is located adjacent to Bush Forever Site No. 247 (Manning Lake and adjacent bushland, Hamilton Hill/Spearwood) which is part of Beeliar Regional Park. This site covers an area of 50.6 ha and includes open water, vegetated wetland, vegetated upland and limestone ridge. The Site meets the selection criteria for providing a representation of ecological communities, rarity, general criteria for the protection of wetland, streamline and estuarine fringing and coastal vegetation.

Other regionally significant Bush Forever Sites surrounding the Project Site include:

- Site No. 244 North Lake and Bibra Lake, North Lake/Bibra Lake
- Site No. 254 South Lake
- Site No. 256 Yangebup and Little Rush Lakes, Yangebup
- Site No. 261 Lake Coogee and Adjacent Bushland, Munster
- Site No. 341 Woodman Point, Coogee/Munster
- Site No. 346 Brownman Swamp, Mt Brown Lake and Adjacent Bushland, Henderson/Naval Base
- Site No. 391 Thomsons Lake Nature Reserve and Adjacent Bushland, Beeliar

Several of these sites are included in the Beeliar Regional Park.

Summary

Each of these reserves and Bush Forever Sites could provide potential habitat for Black Cockatoos, and subsequently it could be considered that clearing the small area of foraging habitat present within the Project Site would be likely to have minimal impact on Black Cockatoos. However, while irregular use of small bushland areas for foraging may not be significant individually, the collective use of these remnants is likely to be important for the long-term survival of Black Cockatoos. Therefore, although only 2.96 ha of high quality Black Cockatoo foraging habitat is present within the Project Site, clearing it could potentially impact the future survival of Black Cockatoos on the Swan Coastal Plain.

6.2.4 Graceful Sun Moth

The Graceful Sun Moth (*Synemon gratiosa*; GSM) is a day-flying moth endemic to the south-west of Western Australia. Once widespread on the Swan Coastal Plain, the moth is now only present in a few scattered conservation areas, due to dramatically increased urban development destroying the moths' habitat. The species is listed as rare or likely to become extinct under the WC Act, and endangered under the EPBC Act.

There is limited information on the ecology and biology of the GSM, however, it appears that the remaining populations are severely fragmented and declining (Department of Environment and Conservation, 2010a). The larvae of the GSM inhabit sandy soils and feed upon root mats formed by *Lomandra maritima* and *L. hermaphrodita*. The GSM is only active in autumn, unlike the majority of Lepidoptera that are most active during spring and summer months. The active periods for the GSM dictate the scheduling for field surveys for the species; DEC has published species and habitat survey guidelines for the GSM (Department of Environment and Conservation, 2010b).

The GSM is closely associated with *Banksia* woodland and this vegetation occurs within the Project site. There is some limited suitable habitat within the Project Site and *Lomandra maritima* was recorded in the



field survey, as well as during the 2009 survey (GHD, 2009). This indicates that the Project Site may be used by the Graceful Sunmoth; however, a GSM survey conducted by GHD in 2011 in several Lot areas to the south of the Project Site recorded no GSM (GHD, 2011), and therefore it is unlikely that the GSM would be present within the Project Site. While this 2011 survey did not include the Project Site, it is still unlikely that the GSM would inhabit the Project site due to the highly degraded nature of the vegetation and surrounding development.



7. Conclusion

7.1 Summary

Overall the Project Site is largely degraded, developed for industry and is dominated by weeds. However, there are patches of vegetation in good condition that would provide potential foraging habitat for Black Cockatoos. Carnaby's Black Cockatoo was identified during the field survey as present and utilising this habitat within the Project Site. Accordingly, an impact assessment of clearing the Project Site was carried out using the Significant Impact Guidelines 1.1 (DSEWPaC, 2009) and the Draft DSEWPaC referral guidelines (DSEWPaC, 2011).

Based on the Significant Impact Guidelines 1.1 (DSEWPaC, 2009), clearing of 2.96 of good quality feeding habitat is unlikely to be considered critical to the survival of Black Cockatoo species. This outcome is partly due to the Project Site being connected to a larger corridor of bushland, Manning Park, which is part of Beeliar Regional Park, and which provides feeding habitat.

Based on the draft DSEWPaC referral guidelines, clearing the vegetation and development of the Hilltop/Emplacement Crescent Project Site would have a direct impact on Black Cockatoo feeding habitat and given this, referral to DSEWPaC may be required. It is important to note, however, that the referral guidelines used in this assessment are in the draft phase and are open to interpretation; referral may not be required unless to ensure legal certainty. It is recommended that clearing of the feeding habitat, which occurs primarily on the eastern edge of the Project Site, be minimised or avoided.

Furthermore, vegetation type VT1, which occurs on the limestone ridge on the eastern side of the Project Site, has similarities to a DEC-listed TEC, (*Melaleuca huegelii – Melaleuca acerosa* [currently *M. systena*] shrublands on limestone ridges). A vegetation survey in spring (when annual species are present) would be required to confirm whether VT1 is a TEC.

One weed species, bridal creeper (**Asparagus asparagoides*) (Declared and WoNS), should be managed during construction phase to prevent the spread of the plants.

7.2 Recommendations

Based on the likely impacts to Black Cockatoos, in particular to Carnaby's Black Cockatoo, it is recommended that:

- Clearing of the 2.96 ha of foraging habitat should be minimised or avoided;
- A further assessment of VT1 is required in Spring to provide certainty on its status as a TEC; and
- Where possible clearing and development be undertaken in areas that are degraded.



8. References

- Australian Weeds Committee. (2004). *Bridal creeper: Asparagus asparagoides*. Retrieved December 2011, from Weeds of National Significance: http://www.weeds.org.au/WoNS/bridalcreeper/
- Australian Weeds Committee. (2010). *Weeds of National Significance: Update 2010*. Launceston: Commonwealth of Australia.
- Agriculture & Resource Management Council of Australia & New Zealand, Australian & New Zealand Environment & Conservation Council and Forestry Ministers. (2000). *Weeds of National Significance Bridal Creeper (Asparagus asparagoides) Strategic Plan.* Launceston: National Weeds Strategy Executive Committee.
- Department of Environment and Conservation (2010a). *Interim Graceful Sun moth report; Swan Coastal Plain & Midwest Region.* August 2010. Department of Environment and Conservation, Perth.
- Department of Environment and Conservation (2010b). *Survey guidelines for the Graceful Sun Moth* (*Synemon gratiosa*) & *site habitat assessments. Version 1.2.* November 2010. Department of Environment and Conservation, Perth.
- Department of Environment and Conservation (2012). *FloraBase*. Retrieved May 2012, from FloraBase: www.florabase.dec.wa.gov.au.
- Department of Planning (2011) Metropolitan Region Scheme (MRS) Potential habitat for the Carnaby's Black Cockatoo which may require further assessment. Department of Planning: Mapping and GeoSpatial Branch
- Department of Planning (2012). *Black Cockatoos on the Swan Coastal Plain.* Retrieved May 2012, from http://www.planning.wa.gov.au/dop_pub_pdf/Black_cockatoos_on_Swan_Coastal_Plain.pdf
- Department of Sustainability, Environment, Water, Population and Communities (2011). *Environmental Protection and Biodiversity Conservation Act 1999 draft referral guidelines for three threatened black cockatoo species*. Department of Sustainability, Environment, Water, Population and Communities. Australian Government Canberra.
- Department of Sustainability, Environment, Water, Population and Communities (2009). *Matters of National Environmental Significance Significant Impact Guidelines 1.1. Environmental Protection and Biodiversity Conservation Act 1999.* Department of Sustainability, Environment, Water, Population and Communities. Australian Government Canberra.
- English, V., & Blythe, J. (1997). *Identifying and Conserving Threatened Ecological Communities in the South West Botanical Province*. Perth: Department of Conservation and Land Management.
- GHD (2009). Cockburn Coast: Supplementary Flora and Fauna Assessment. GHD, Perth.

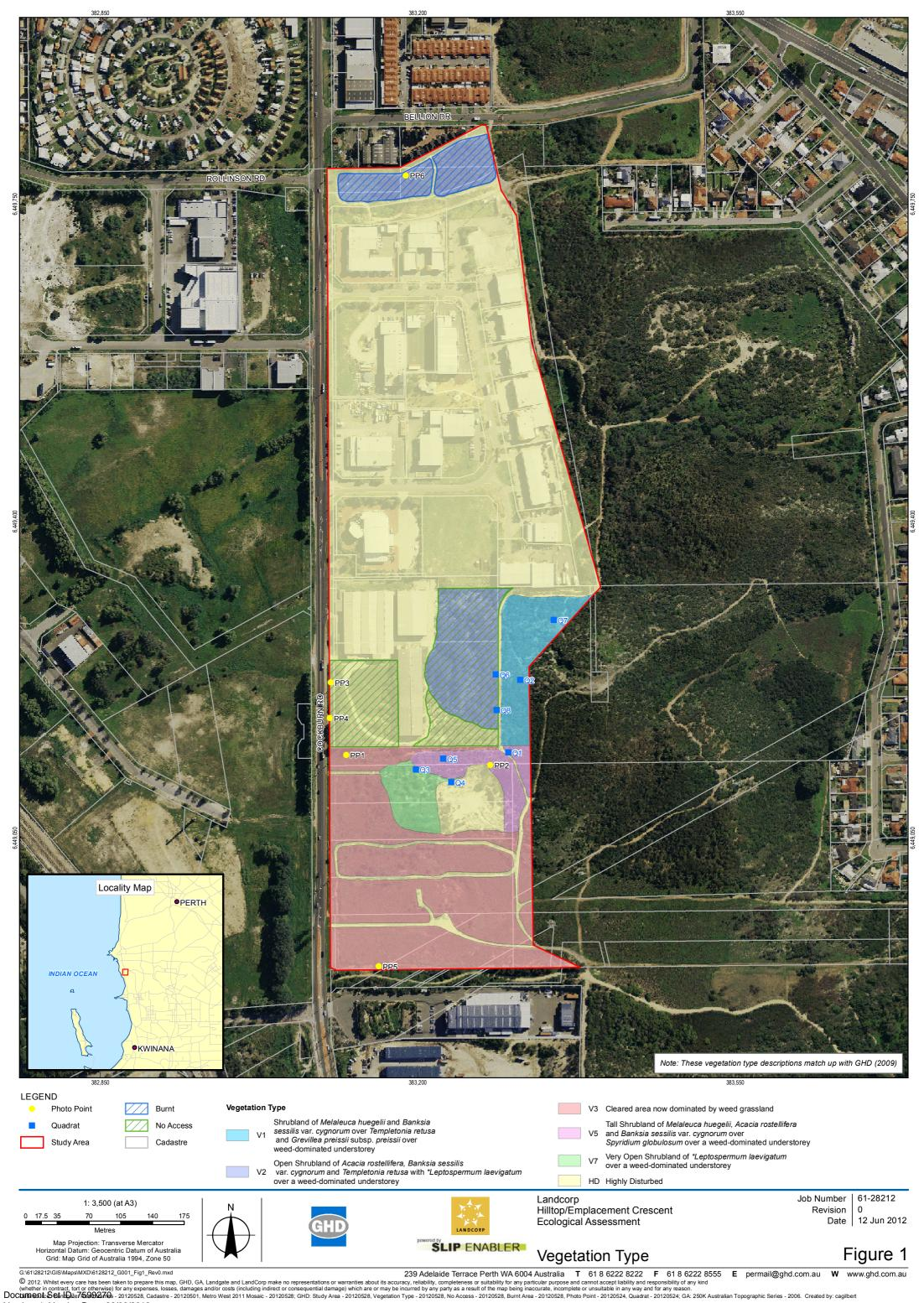


- GHD (2011). Report for Lots 26, 2104, 9906, 9907 and 9908 Cockburn. Graceful Sun-moth Survey. GHD, Perth.
- GHD (2012). Cockburn Coast: Robb Jetty: Ecological Assessment. GHD, Perth.
- Groom, C. (2011). Plants Used by Carnaby's Black Cockatoo. Department of Environment and Conservation, Perth, Western Australia.
- The Government of Western Australia. (2000). *Bush Forever Keeping the Bush in the City*. Volumes 1 (Policies, Principals and Processes) & 2 (Directory of Bush Forever Sites). Perth.
- The Government of Western Australia. (2010). *CAR Analysis Report 2009*. Perth: WA Department of Environment and Conservation.

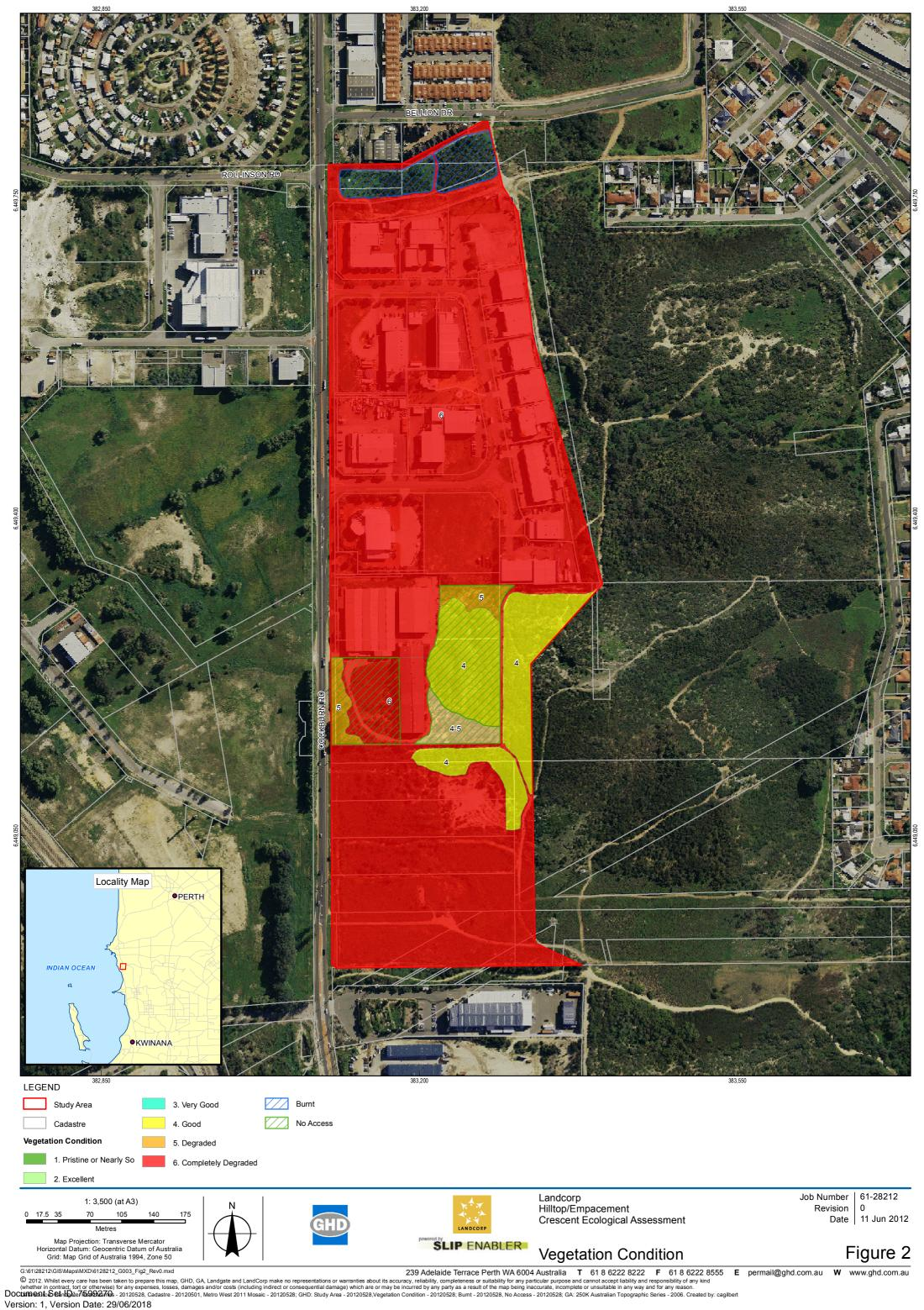


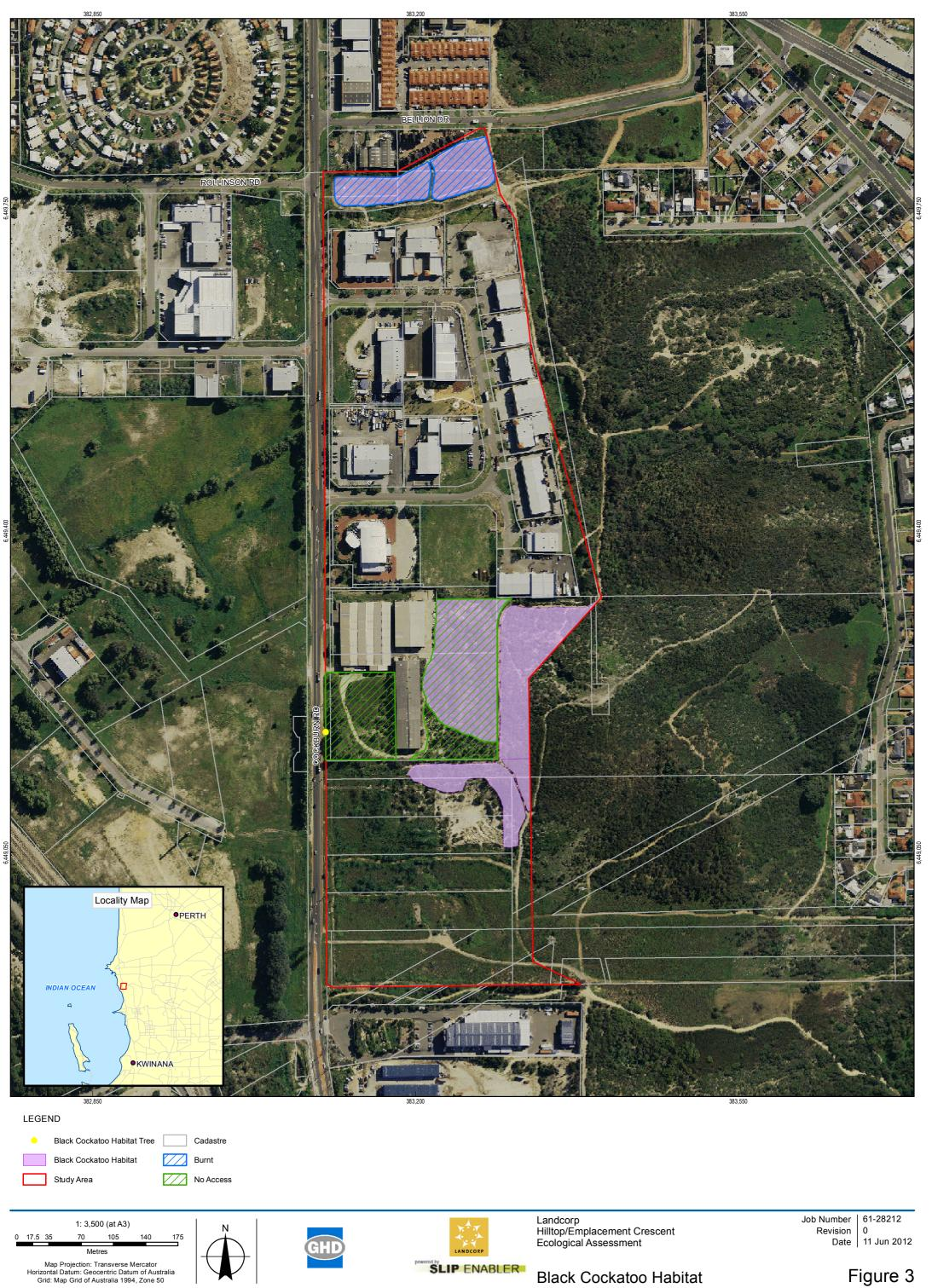
Appendix A Figures

- Figure 1 Vegetation types and quadrat locations
- Figure 2 Vegetation condition
- Figure 3 Black cockatoo habitat



Version: 1, Version Date: 29/06/2018





G:\61\28212\GIS\Maps\MXD\6128212_G002_Fig3_Rev0.mxd

239 Adelaide Terrace Perth WA 6004 Australia T 61 8 6222 8222 F 61 8 6222 8555 E permail@ghd.com.au W www.ghd.com.au

© 2012. Whilst every care has been taken to prepare this map, GHD, GA, Landgate and LandCorp make no representations or warranties about its accuracy, reliability, completeness or suitability for any particular purpose and cannot accept any kind (whether in contract, tort or otherwise) for any expenses, losses, damages and/or costs (including indirect or consequential damage) which are or may be incurred by any party as a result of the map being inaccurate, incomplete or unsuitable in any way and for any reason. DOCUMENTICS End District Set in Distric

Version: 1, Version Date: 29/06/2018



Appendix B Conservation codes

61/28212/122831

Hilltop/Emplacement Crescent Ecological assessment



Conservation Category	Definition	
Extinct	Taxa not definitely located in the wild during the past 50 years.	
Extinct in the Wild	Taxa known to survive only in captivity.	
Critically Endangered	Taxa facing an extremely high risk of extinction in the wild in the immediate future.	
Endangered	Taxa facing a very high risk of extinction in the wild in the near future.	
Vulnerable	Taxa facing a high risk of extinction in the wild in the medium- term.	
Near Threatened	Taxa that risk becoming Vulnerable in the wild.	
Conservation Dependent	Taxa whose survival depends upon ongoing conservation measures. Without these measures, a conservation dependent taxon would be classified as Vulnerable or more severely threatened.	
Data Deficient (Insufficiently Known)	Taxa suspected of being Rare, Vulnerable or Endangered, but whose true status cannot be determined without more information.	
Least Concern	Taxa that are not considered Threatened.	

Categories and Definitions for EPBC Act Listed Flora and Fauna Species

WC Act and DEC Conservation Codes and Descriptions for Threatened (Declared Rare) and Priority Flora Species.

Code	Conservation Category	Definition
x	Presumed Extinct Flora (Declared Rare Flora – Extinct)	Taxa which have been adequately searched for and there is no reasonable doubt that the last individual has died, and have been gazetted as such (Schedule 2 under the Wildlife Conservation Act 1950).
Т	Threatened Flora (Declared Rare Flora – Extant)	Taxa which have been adequately searched for, and are deemed to be in the wild either rare, in danger of extinction, or otherwise in need of special protection, and have been gazetted as such (Schedule 1 under the Wildlife Conservation Act 1950).
		Threatened Flora are further ranked by the Department according the their level of threat using IUCN Red List criteria:
		 CR: Critically Endangered – considered to be facing an extremely high risk of extinction in the wild;
		 EN: Endangered – considered to be face a very high risk of extinction in the wild; and
		 VU: Vulnerable – considered to be facing a high risk of extinction in the wild.

61/28212/122831

Hilltop/Emplacement Crescent Ecological assessment



P1	Priority 1 – Poorly Known Taxa	Taxa that are known from one or a few collections or sight records (generally less than five), all on lands not managed for conservation, e.g. agricultural or pastoral lands, urban areas, Shire, Westrail and Main Roads WA road, gravel and soil reserves, and active mineral leases and under threat of habitat destruction or degradation. Taxa may be included if they are comparatively well known from one or more localities but do not meet adequacy of survey requirements and appear to be under immediate threat from known threatening processes
P2	Priority 2 – Poorly Known Taxa	Taxa that are known from one or a few collections or sight records, some of which are on lands not under imminent threat of habitat destruction or degradation, e.g. national parks, conservation parks, nature reserves, State forest, vacant Crown land, water reserves, etc. Taxa may be included if they are comparatively well known from one or more localities but do not meet adequacy of survey requirements and appear to be under threat from known threatening processes.
P3	Priority 3 – Poorly Known Taxa	Taxa that are known from collections or sight records from several localities not under imminent threat, or from few but widespread localities with either large population size or significant remaining areas of apparently suitable habitat, much of it not under imminent threat. Taxa may be included if they are comparatively well known from several localities but do not meet adequacy of survey requirements and known threatening processes exist that could affect them.
P4	Priority 4 – Rare, Near Threatened and other taxa in need of monitoring	 <u>Rare</u>. Taxa that are considered to have been adequately surveyed, or for which sufficient knowledge is available, and that are considered not currently threatened or in need of special protection, but could be if present circumstances change. These taxa are usually represented on conservation lands. <u>Near Threatened</u>. Taxa that are considered to have been adequately surveyed and that do not qualify for Conservation Dependent, but that are close to qualifying for Vulnerable.
		 Taxa that have been removed from the list of threatened species during the past five years for reasons other than taxonomy.
P5	Priority 5 – Conservation Dependent Taxa	Taxa that are not threatened but are subject to a specific conservation program, the cessation of which would result in the taxon becoming threatened within five years.



Priority Class	Description
P1	Prohibits movement of plants or their seeds within the State. This prohibits the movement of contaminated machinery and produce including livestock and fodder.
P2	Eradicate infestation to destroy and prevent propagation each year until no plants remain. The infested area must be managed in such a way that prevents the spread of seed or plant parts on or in livestock, fodder, grain, vehicles and/or machinery.
P3	Control infestation in such a way that prevents the spread of seed or plant parts within and from the property on or in livestock, fodder, grain, vehicles and/or machinery. Treat to destroy and prevent seed set all plants.
P4	Prevent the spread of infestation from the property on or in livestock, fodder, grain, vehicles and/or machinery. Treat to destroy and prevent seed set on all plants.
P5	Infestations on public lands must be controlled.

Department of Agriculture and Food Declared Plant Control Classes

Listed migratory species

The EPBC Act protects lands and migratory species that are listed under International Agreements.

- Appendices to the Bonn Convention (Convention on the Conservation of Migratory Species of Wild Animals) for which Australia is a Range State under the Convention;
- The Agreement between the Government of Australia and the Government of the Peoples Republic of China for the Protection of Migratory Birds and their Environment (CAMBA);
- The Agreement between the Government of Japan and the Government of Australia for the Protection of Migratory Birds and Birds in Danger of Extinction and their Environment (JAMBA); and
- The Agreement between the Government of Australia and the Government of the Republic of Korea on the Protection of Migratory Birds (ROKAMBA).
- other international agreements approved by the Commonwealth Environment Minister.

An action will require approval from the Environment Minister if the action has, will have, or is likely to have a significant impact on a listed migratory species. Note that some migratory species are also listed as threatened species. The criteria below are relevant to migratory species that are not threatened.

An action has, will have, or is likely to have a significant impact on a migratory species if it does, will, or is likely to:

- substantially modify (including by fragmenting, altering fire regimes, altering nutrient cycles or altering hydrological cycles), destroy or isolate an area of important habitat of the migratory species, or
- result in invasive species that is harmful to the migratory species becoming established* in an area of important habitat of the migratory species, or
- seriously disrupt the lifecycle (breeding, feeding, migration or resting behaviour) of an ecologically significant proportion of the population of the species.

An area of important habitat is:

61/28212/122831



- 1. habitat utilised by a migratory species occasionally or periodically within a region that supports an ecologically significant proportion of the population of the species, or
- 2. habitat utilised by a migratory species which is at the limit of the species range, or
- 3. habitat within an area where the species is declining.

Listed migratory species cover a broad range of species with different life cycles and population sizes. Therefore, what is an ecologically significant proportion of the population varies with the species (each circumstance will need to be evaluated).

*Introducing an invasive species into the habitat may result in that species becoming established. An invasive species may harm a migratory species by direct competition, modification of habitat, or predation.

Conservation Code	Description
Schedule 1	"fauna that is rare or likely to become extinct, are declared to be fauna that is in need of special protection."
Schedule 2	" fauna that is presumed to be extinct, are declared to be fauna that is in need of special protection."
Schedule 3	" birds that are subject to an agreement between the governments of Australia and Japan relating to the protection of migratory birds and birds in danger of extinction are declared to be fauna that is in need of special protection."
Schedule 4	" fauna that is in need of special protection, otherwise than the reasons mentioned [in Schedule 1-3]".

Western Australian Wildlife Conservation Act 1950 Fauna Conservation Codes

DEC Priority Fauna Codes

Conservation	Description					
Category						
Priority 1	Taxa with few, poorly known populations on threatened lands.					
Priority 2	Taxa with few, poorly known populations on conservation lands. Taxa which are known from few specimens or sight records from one or a few localities on lands not under immediate threat of habitat destruction or degradation, e.g. national parks, conservation parks, nature reserves, State forest, vacant Crown Land, water reserves, etc.					
Priority 3	Taxa, which are known from few specimens or sight records, some of which are on lands not under immediate threat of habitat destruction or degradation.					
Priority 4	Rare taxa. Taxa which are considered to have been adequately surveyed and which, whilst being rare (in Australia), are not currently threatened by any identifiable factors. These taxa require monitoring every 5-10 years.					
Priority 5	Taxa is in need of monitoring. Taxa which are not considered threatened but are subject to a specific conservation program, the cessation of which would result in the species becoming threatened within five years.					

61/28212/122831



Appendix C **Flora** Species list Quadrat data Likelihood of occurrence assessment Threatened and Priority Ecological Communities map



Fanity	Name	status
Apiaceae	Foeniculum vulgare	*
Apocynaceae	Nerium oleander	*
Arecaceae	Phoenix dactylifera	*
Asparagaceae	Acanthocarpus preissii	
sparagaceae	Asparagus asparagoides	*
Asparagaceae	Lomandra maritima	
Asphodelaceae	Trachyandra divaricata	*
Asteraceae	Taraxacum officinale	*
Caprifoliaceae	Scabiosa atropurpurea	*
Casuarinaceae	Allocasuarina huegeliana	
Chenopodiaceae	Rhagodia baccata	
Crassulaceae	Crassula sp.	
Cyperaceae	Ficinia nodosa	
Cyperaceae	Lepidosperma squamatum	
Euphorbiaceae	Euphorbia terracina	*
Euphorbiaceae	Ricinus communis	*
Fabaceae	Acacia cyclops	
Fabaceae	Acacia lasiocarpa	
abaceae	Acacia rostellifera	
Fabaceae	Acacia saligna	
abaceae	Lupinus cosentinii	*
Fabaceae	Templetonia retusa	
abaceae	Trifolium sp.	*
Geraniaceae	Pelargonium capitatum	*
lemerocallidaceae	Dianella revoluta	
ridaceae	Gladiolus sp.	*
ridaceae	Romulea rosea	*
Veliaceae	Melia azedarach	
Voraceae	Ficus carica	*
Vyrtaceae	Agonis flexuosa	
Vyrtaceae	Callistemon sp.	*
Vyrtaceae	Calothamnus quadrifidus	
Vyrtaceae	Eucalyptus decipiens	
Vyrtaceae	Eucalyptus gomphocephala	
Vyrtaceae	Eucalyptus petrensis	
Vyrtaceae	Eucalyptus platypus	*
Vyrtaceae	Leptospermum laevigatum	*
Nyrtaceae	Melaleuca huegelii	
Nyrtaceae	Melaleuca lanceolata	planted
Vyrtaceae	Melaleuca systena	
Dleaceae	Olea europaea	*
Dnagraceae	Oenothera sp.	*
Poaceae	Bromus diandrus	*
Poaceae	Cynodon dactylon	*
Poaceae	Lagurus ovatus	*
Proteaceae	Banksia dallanneyi	
Proteaceae	Banksia sessilis	
Proteaceae	Grevillea preissii	



Flora species observed at the Project Site

Family	Warre	5 ^{ratus}	
Proteaceae	Hakea prostrata		
Ranunculaceae	Clematis linearifolia		
Restionaceae	Desmocladus flexuosus		
Rhamnaceae	Spyridium globulosum		
Scrophulariaceae	Eremophila glabra	planted	
Solanaceae	Solanum nigrum	*	
Vitaceae	Vitis sp.	*	

* weed species

.



Hilltop/Emp Described MGA Zone	•	Date	Site 16/05/2012 6449145 mN	7 1	Quadrat .763357 E	10 m x 10 m -32.087853 S
Habitat	Ridge of limesto		0449145 1111	115.	.703337 E	-32.007033 3
Soil	Light grey-white					
	Limestone 2-10					
mixed weed						empletonia retusa over Asparagus asparagoides
Veg Condit	i on Good					
Fire Age∀e	ry Old (>20 years	5)				
Notes	Flat. Good drainage. Weeds (includir Bare ground <2 Logs 0% Twigs 2-10% Leaves 10-30%	•	eper), rabbits, rut	bbish.		







Specie	26
Opeen	

opecies
Acacia cyclops
*Asparagus asparagoides (Declared P1 and WoNS)
Banksia sessilis
*Euphorbia terracina
Lomandra maritima
Melaleuca systena
Spyridium globulosum
Templetonia retusa




Twigs 2-10%

Hilltop/Emplacement Cres Site Q2 Described by ML&LZ Date 16/05/2012 Type Quadrat 10 m x 10 m -32.087133 **S** MGA Zone 50 383313 mE 6449225 **mN** 115.763504 **E** Habitat Mid-slope of limestone outcrop Soil Light grey-white sand Rock Type Limestone 2-10% Vegetation Shrubland of Melaleuca huegelii and Templetonia retusa over Low Open Shrubland of Banksia sessilis and Melaleuca systema over mixed weedy Very Open Grassland. Veg Condition Good Fire AgeVery Old (>20 years) Notes Moderate-steep NNW slope. Good drainage. Weeds (including bridal creeper), rabbits. Bare ground 2-10% Logs 0%







Species

*Asparagus asparagoides (Declared P1 and WoNS)

Banksia sessilis

*Lagurus ovatus

Melaleuca huegelii

Melaleuca systena

*Romulea rosea Templetonia retusa



Hilltop/Emplacement Cres Described by ML&LZ Date				Site 16/05/2012	Q3 Type	Quadrat	10 m x 10 m
MGA Zone	50	38319	98 mE	6449126 mN	1	15.762274 E	-32.088014 S
Habitat	Flat we	edy swa	le.				
Soil	Dark gr	ey-light	brown sand				
Rock Type	Limesto	one <2%	1				
Vegetation	Tall Sh	rubland	of *Leptosp	ermum laevigatun	over m	nixed weedy Gr	rassland and Herbland.
Veg Condi	tion Con	npletely	Degraded				
Fire AgeOl	d (>5 yea	ars)					
Notes	Good d Asbesto	round <2 % <2%	oed rubbish,	weeds, 4x4 track	S.		



Species
Acacia saligna
*Foeniculum vulgare
*Gladiolus sp.
*Leptospermum laevigatum
*Pelargonium capitatum
*Ricinus communis
*Scabiosa atropurpurea



Hilltop/Em Described MGA Zone	•	Date 7 mF	Site 16/05/2012 6449112 mN	Q4 Type 11	Quadrat 5.762686 E	10 m x 10 m -32.088144 S
Habitat	Weedy lower slo				5.702000 E	-02.000144 0
Soil	Light grey-white	•				
Rock Type	Limestone 30-70					
Vegetation	Tall Open Scrub	of *Leptosp	ermum laevigatu	<i>m</i> with w	weedy underst	orey.
Veg Condi	tion Completely D	Degraded				
Fire AgeO	d (>20 years)					
Notes	Steep S slope. Good drainage. Weeds. Bare ground 30- Logs 0% Twigs 0% Leaves <2%	70%				



Species

*Leptospermum laevigatum Templetonia retusa



Hilltop/Emplacement Cres

Described by ML&LZ Date

MGA Zone 50 383228 mE

HabitatMiddle slope.SoilLight grey-white sand

Rock Type Limestone <2%

Vegetation Closed Tall Scrub of *Templetonia retusa*, *Spyridium globulosum* and *Melaleuca huegelii* over Low Open Shrubland of *Melaleuca systena*, *Acacia rostellifera* and *Banksia sessilis* over mixed weedy Grassland and Herbland.

Site

16/05/2012

6449138 mN

Q5

Type Quadrat

115.762593 E

10 m x 10 m

-32.087909 **S**

Veg Condition Good

Fire AgeVery Old (>20 years) Notes Moderate W slope

Moderate W slope. Good drainage. Weeds (including bridal creeper), rabbits, 4x4 tracks. Bare ground <2% Logs 0% Twigs 2-10% Leaves 10-30%





Species

Acacia rostellifera

*Asparagus asparagoides (Declared P1 and WoNS)

Banksia sessilis

*Euphorbia terracina

*Lagurus ovatus


Melaleuca huegelii

Melaleuca systena Spyridium globulosum


Templetonia retusa



Hilltop/Emplacement Cres Described by ML&LZ	Site 16/05/2012	Q6 Type Quadrat	10 m x 10 m
MGA Zone 50 383286	6449231 mN	115.763219 E	-32.087076 S
Habitat Mid-slope.			
Soil Light grey-white	sand		
Rock Type Limestone <2%			
Vegetation Tall Open Scrub over mixed weedy Very Open linearifolia, *Trachyandra diva Veg Condition Good	Grassland and Very Open	Herbland of * Euphorbia	
Fire AgeOld (5-20 years)			
Notes Moderate NW slo Good drainage. Weeds, edge effo	ect rabbits. assessed from the track as	there was no access to	o this fenced area.







Species
Acacia rostellifera
Acanthocarpus preissii
Clematis linearifolia
*Euphorbia terracina
*Leptospermum laevigatum
*Scabiosa atropurpurea
Spyridium globulosum
*Trachyandra divaricata



Hilltop/Emplacement Cres

Described byML&LZDateMGA Zone50383350 mEHabitatMid-slope/breakawaySoilLight grey-white sand

Rock Type Limestone 10-30%

Site Q7 16/05/2012 **Typ**

Type Quadrat 115.763905 **E** 10 m x 10 m -32.086541 **S**

Vegetation Closed Tall Scrub of *Melaleuca huegelii* and *Spyridium globulosum* over mixed weedy Very Open Grassland and Very Open Herbland of **Asparagus asparagoides* (Declared P1, WoNS), *Clematis linearifolia* and weedy species.

6449291 mN

Veg Condition Good

Fire AgeVery Old (>20 years)

Notes Steep N slope. Good drainage. Weeds (including bridal creeper). Bare ground 10-30% Logs 0% Twigs 2-10% Leaves 2-10%



Species
Acacia rostellifera
*Asparagus asparagoides (Declared P1 and WoNS)
Clematis linearifolia
Melaleuca huegelii
Melaleuca systena
Spyridium globulosum



Hilltop/Em Described		nent Cres ML&LZ	Date	Site 16/05/2012	Q8 Type	Quadrat	10 m x 10 m
MGA Zone	50	38328	87 mE	6449192 mN	1	15.763225 E	-32.087428 S
Habitat	Lowe	er slope.					
Soil	Light	grey-white	sand				
Rock Type	Lime	stone <2%					
	weedy						nd Spyridium globulosum a terracina and *Scabiosa
Ver Cerel	4 O		ما م ما				

Veg Condition Good-Degraded

Fire AgeOld (5-20 years) Notes

Gentle NW slope. Good drainage. Weeds, edge effect rabbits. This quadrat was assessed from the track as there was no access to this fenced area. Bare ground <2% Logs 0% Twigs 2-10% Leaves 2-10% Db4266 Ph4266



Species
Acacia rostellifera
*Euphorbia terracina
*Leptospermum laevigatum
*Scabiosa atropurpurea
Spyridium globulosum



Hilltop/Emplacement CresSDescribed byML&LZDate16/05/2012ConstructionConstruction6449142mE MGA Zone 50 383121 **mE**

Site PP1 6449142 **mN**

Type Photo point






Hilltop/Emplacement CresSiteDescribed byML&LZDate16/05/201250383280 mE6449131 mN

Site PP2

Type Photo point





Hilltop/Emplacement CresDescribed byML&LZDateMGA Zone50383104mE

 Site
 PP3

 16/05/2012
 Type

 6449222 mN

PP3 **Type** Photo point





Hilltop/Emplacement CresSitePP4Described byML&LZDate16/05/2012TypeMGA Zone50383103 mE6449183 mN





Hilltop/Emplacement CresDescribed byML&LZDateMGA Zone50383160mE

 Site
 PP5

 16/05/2012
 Type

 6448901 mN

PP5 **Type** Photo point






 Hilltop/Emplacement Cres
 Site
 PP6

 Described by
 ML&LZ
 Date
 16/05/2012
 Type
 Photo point

 MGA Zone
 50
 383185
 mE
 6449784
 mN
 Photo point





Definitions for flora likelihood of occurrence assessment

Likelihood of occurrence	Definition
Known	Species definitely recorded within the Project Site either from previous records or field survey results.
Likely	Species previously recorded within 10 km and suitable habitat occurs at the Project Site.
Possible	Species previously recorded within 10 km with marginally suitable habitat occurring at the Project Site. OR
	Species not previously recorded within 10 km, but suitable habitat occurs at the Project Site.
Unlikely	Species previously recorded within 10 km but suitable habitat does not occur at the Project Site.
Highly unlikely	Species not previously recorded within 10 km, suitable habitat does not occur at the Project Site and/ or Project Site is outside the species' natural distribution.

Conservation significant flora likelihood of occurrence assessment

Species	Status		Description and habitat requirements	Search	Search Likelihood of occurrence	Likelihood of occurrence
	State	Federal		NatureMap	EPBC	
Acacia lasiocarpa var. bracteolata long peduncle variant (G.J. Keighery 5026)	P1		Shrub, 0.4-1.5 m high. Fl. yellow, May or Aug. Grey or black sand over clay. Swampy areas, winter wet lowlands.	X		Unlikely Recorded within 10 km but no suitable habitat.
Andersonia gracilis Slender Andersonia	Threatened	Endangered	Slender erect or open straggly shrub, 0.1-0.5(-1) m high. Fl. white-pink-purple, Sep to Nov. White/grey sand, sandy clay, gravelly loam. Winter-wet areas, near swamps.		Х	Highly Unlikely Not recorded within 10 km and no suitable habitat.



Species	Status		Description and habitat requirements	Search		Likelihood of occurrence
	State	Federal		NatureMap	EPBC	
Angianthus micropodioides	P3		Erect or decumbent annual, herb, 0.03-0.15 m high. Fl. yellow-white, Nov to Dec or Jan to Feb. Saline sandy soils. River edges, saline depressions, claypans.	X		Unlikely Recorded within 10 km but no suitable habitat.
Austrostipa mundula	P2		No description.	Х		Unknown. Recorded within 10 km but habitat unknown.
<i>Beyeria cinerea</i> subsp. <i>cinerea</i>	P3		No description.	X		Unknown. Recorded within 10 km but habitat unknown.
Bossiaea modesta	P2		Slender, trailing & twining shrub. Fl. yellow & red, Oct to Dec. Soils derived from granite. Damp areas close to stream.	X		Unlikely Recorded within 10 km but no suitable habitat.
<i>Caladenia huegelii</i> King Spider-orchid, Grand Spider-orchid, Rusty Spider-orchid	Threatened	Endangered	Tuberous, perennial, herb, 0.25-0.6 m high. Fl. green & cream & red, Sep to Oct. Grey or brown sand, clay loam.	Х	X	Possible Recorded within 10 km and marginally suitable habitat is present.
Calothamnus graniticus subsp. leptophyllus	P4		Erect, multi-stemmed shrub, 1-2 m high. Fl. red, Jun to Aug. Clay over granite, lateritic soils. Hillsides.	X		Unlikely Recorded within 10 km but no suitable habitat.

61/28212/122831 Hilltop/Emplacement Crescent Ecological assessment



Species Status			Description and habitat requirements	Search		Likelihood of occurrence	
	State	Federal		NatureMap	EPBC		
Centrolepis caespitosa	P4	Endangered	Tufted annual, herb (forming a rounded cushion up to 25 mm across). FI. Oct to Dec. White sand, clay. Salt flats, wet areas.		x	Highly unlikely Not recorded within 10 km and no suitable habitat.	
Dampiera triloba	P1		Erect perennial, herb or shrub, to 0.5 m high. Fl. blue, Aug to Dec.	X		Unknown. Recorded within 10 km but habitat unknown.	
<i>Darwinia foetida</i> Muchea Bell	Threatened	Critically Endangered	Erect, or spreading, shrub to 0.7 m high, often using other shrubs for support. Young branches are slender, green-brown with prominent, decurrent leaf bases, becoming grey and woody. Fl. green, Oct to Nov. Grey or white sand, swampy, seasonally wet sites, alongside sump land (land acting as a pit or well where water collects). Winter-damp to wet clay under <i>Regelia inops</i> and <i>Kunzea recurva</i> tall shrubland, over Pink-flowered Myrtle (<i>Hypocalymma robustum</i>) low shrubland or low Melaleuca spp. shrubland.		Х	Highly unlikely Not recorded within 10 km and no suitable habitat.	
Dodonaea hackettiana Hackett's Hopbush	P4		Erect shrub or tree, 1-5 m high. Fl. yellow- green/red, mainly Jul to Oct. Sand. Outcropping limestone.	X		Likely Recorded within 10 km and suitable habitat is present.	
Grevillea olivacea	P4		Erect, non-lignotuberous shrub, 1-4.5 m high. Fl.	X		Likely	



Species	Status		Description and habitat requirements	Search		Likelihood of occurrence
	State	Federal		NatureMap	EPBC	
Olive Grevillea			red/red-pink, Jun to Sep. White or grey sand. Coastal dunes, limestone rocks. Amongst medium trees, or low trees; in gravelly soil, or sand, or loam; occupying limestone cave entrance, lateritic sandplain, limestone swamp flats.			Recorded within 10 km and suitable habitat is present.
Grevillea thelemanniana subsp. thelemanniana Spider Net Grevillea	P4		No description.	x		Unknown. Recorded within 10 km but habitat unknown.
<i>Hibbertia spicata</i> subsp. <i>leptotheca</i>	P3		Erect or spreading shrub, 0.2-0.5 m high. Fl. yellow, Jul to Oct. Sand. Near-coastal limestone ridges, outcrops & cliffs.	x		Likely Recorded within 10 km and suitable habitat is present.
Hydrocotyle lemnoides Aquatic Pennywort	P4		Aquatic, floating annual, herb. Fl. purple, Aug to Oct. Swamps.	X		Unlikely Recorded within 10 km but no suitable habitat.
<i>Isopogon uncinatus</i> Hook-leaf Isopogon	Threatened	Endangered	Tufted spreading or prostrate, non-lignotuberous shrub, 0.05-0.4 m high. FI. yellow/cream, Oct to Nov. Loam or sand on granite, peaty sand. Swampy depressions, hillslopes.		Х	Highly unlikely – this is probably a misidentification as <i>Isopogon</i> <i>uncinatus</i> appears to occur solely on the south coast of Western Australia (Department of Environment and Conservation, 2012).

Hilltop/Emplacement Crescent Ecological assessment



Species	Status		Description and habitat requirements	Search	Search Likelihood of	
	State	Federal		NatureMap	EPBC	
Jacksonia gracillima	P3		No description.	x		Unknown. Recorded within 10 km but habitat unknown.
<i>Jacksonia sericea</i> Waldjumi	P4		Low spreading shrub, to 0.6 m high. Fl. orange, usually Dec or Jan to Feb. Calcareous & sandy soils.	X		Likely Recorded within 10 km and suitable habitat is present.
<i>Lepidosperma rostratum</i> Beaked Lepidosperma	Threatened	Endangered	Rhizomatous, tufted perennial, grass-like or herb (sedge), 0.5 m high. Fl. brown. Peaty sand, clay.		x	Highly unlikely Not recorded within 10 km and no suitable habitat.
Microtis quadrata	P4		No description.	x		Unknown. Recorded within 10 km but habitat unknown.
Phlebocarya pilosissima subsp. pilosissima	P3		Shortly rhizomatous, compactly tufted perennial, grass-like or herb, 0.15-0.4 m high. Fl. cream- white, Aug to Oct. White or grey sand, lateritic gravel.	x		Possible Recorded within 10 km and marginally suitable habitat is present.
Pimelea calcicola	P3		Erect to spreading shrub, 0.2-1 m high. Fl. pink, Sep to Nov. Sand. Coastal limestone ridges.	x		Likely Recorded within 10 km and suitable habitat is present.
Stylidium longitubum	P3		Erect annual (ephemeral), herb, 0.05-0.12 m	х		Unlikely

Hilltop/Emplacement Crescent Ecological assessment



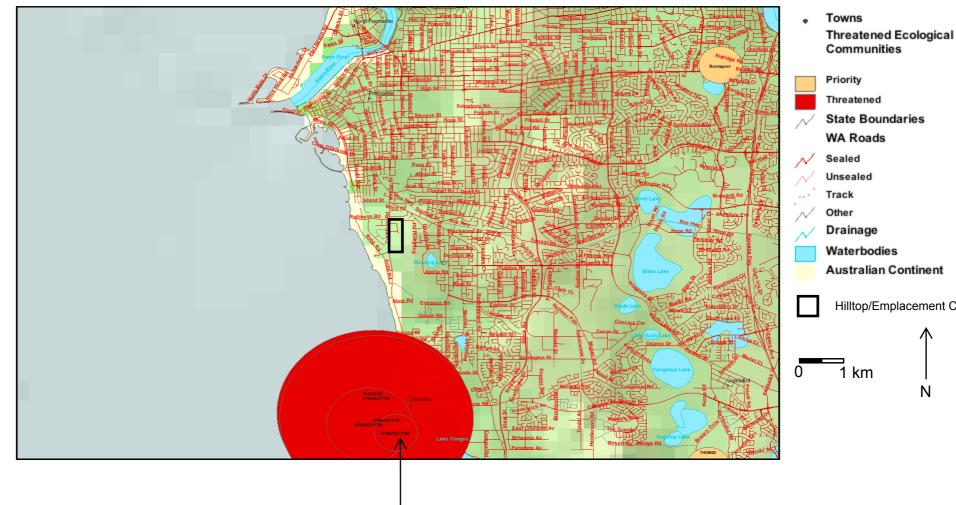
Species	Status		Description and habitat requirements	Search		Likelihood of occurrence
	State	Federal		NatureMap	EPBC	
Jumping Jacks			high. Fl. pink, Oct to Dec. Sandy clay, clay. Seasonal wetlands.			Recorded within 10 km but no suitable habitat.
Stylidium maritimum	P3		Caespitose perennial, herb, 0.3-0.7 m high, Leaves tufted, linear to narrowly oblanceolate, 10-40 cm long, 1-5.5 mm wide, apex acute to mucronate, margin involute, glabrous. Membraneous scale leaves present at base of mature leaves. Scape glandular throughout. Inflorescence paniculate. Fl. white/purple, Sep to Nov. Sand over limestone. Dune slopes and flats. Coastal heath and shrubland, open <i>Banksia</i> woodland.	x		Likely Recorded within 10 km and suitable habitat is present.
<i>Thelymitra variegata</i> Queen of Sheba	P3		Tuberous, perennial, herb, 0.1-0.35 m high. Fl. orange & red & purple & pink, Jun to Sep. Sandy clay, sand, laterite.	x		Possible Recorded within 10 km and marginally suitable habitat is present.
Verticordia plumosa var. ananeotes	Threatened	Endangered	Erect, sparsely branched shrub, 0.3-0.5 m high. Fl. pink-purple/white, Nov to Dec. Sandy loam. Seasonally inundated plains.	x		Unlikely Recorded within 10 km but no suitable habitat.

Hilltop/Emplacement Crescent Ecological assessment



Threatened and Priority Ecological Communities surrounding the Hilltop/Emplacement Cresc Project Site

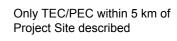
Printed by Melissa Longman on 6/6/2012 Query details :



Quadrats: MYWOODPT01, MYWOODPT02, MYWOODPT03, MYWOODPT04 and WOOD01 Most likely TEC FCT 30a Callitris preissii (or Melaleuca lanceolata) forests and woodlands, Swan Coastal Plain (Vulnerable)

Hilltop/Emplacement Cresc Project Site





FCT = Floristic Community Type





Appendix D Fauna

Species list Likelihood of occurrence assessment

61/28212/122831



		The			
	9	CONNEL	e	,8	-ents
Family	5Pe ^{jes}	common Mame	Introduce	Status	comments
Birds			Í	Í	
Accipitridae	Elanus axillaris	Black-shouldered Kite		Mi	
Artamidae	Cracticus tibicen	Australian Magpie			
Cacatuidae	Eolophus roseicapillus	Galah			
De :#e e: de e				T F -	2 flocks seen flying over, one
Psittacidae	Calyptorhynchus latirostris	Carnaby's Black-Cockatoo	-	T, En	group of 8 and one group of 14
Campephagidae	Coracina novaehollandiae	Black-faced Cuckoo-shrike	*	Mi	
Columbidae	Columba livia	Pigeon	*		
Corvidae	Corvus coronoides	Australian Raven			
Cracticidae		Australian Magpie			
Hirundinidae	Hirundo neoxena	Welcome Swallow			
Meliphagidae	Anthochaera carunculata	Red Wattlebird			
Meliphagidae	Lichmera indistincta	Brown Honeyeater			
Meliphagidae	Phylidonyris niger	White-cheeked Honeyeater			
Meliphagidae	Phylidonyris novaehollandiae	New Holland Honeyeater			
Monarchidae	Grallina cyanoleuca	Magpie lark			
Motacillidae	Anthus novaeseelandiae	Australasian Pipit			
Psittacidae	Trichoglossus haematodus	Rainbow Lorikeet	*		
Rhipiduridae	Rhipidura leucophrys	Willie Wagtail			
Timaliidae	Zosterops lateralis	Silvereye			
Mammals					
Canidae	Canis lupus familiaris	Domesticated Dog	*		
Felidae	Felis catus	Cat	*		
Leporidae	Oryctolagus cuniculus	European Rabbit	*		
Equidae	Equus ferus caballus	Horse	*		



Conservation significant fauna likelihood of occurrence assessment

(see Appendix C for definitions for fauna likelihood of occurrence assessment)

Species	Status		Search		Likelihood of occurrence
	State	Federal	NatureMap	EPBC	
Birds					
Anous tenuirostris melanops	Threatened	Vulnerable	х	х	Unlikely
Australian Lesser Noddy					No suitable habitat for the species within the Project Site. However, it has been recorded within 10 km of the Project Site.
Botaurus poiciloptilus	Threatened	Endangered		х	Highly Unlikely
Australasian Bittern					No suitable habitat, as this species prefers wetlands with dense vegetation.
Burhinus grallarius	P4		х		Unlikely
Bush Stone-curlew					No suitable habitat for the species within the Project Site, as this species prefers grassy woodlands. However, it has been recorded within 10 km of the Project Site.
Calyptorhynchus banksii naso	Threatened	Vulnerable	х	х	Likely
Forest Red-tailed Black- Cockatoo					Suitable foraging habitat present within the Project Site.
Calyptorhynchus baudinii	Threatened	Vulnerable	х	х	Likely
Baudin's Cockatoo					Suitable foraging habitat present within the Project Site.
Calyptorhynchus latirostris	Threatened	Endangered	х	х	Known



Species	Status		Search		Likelihood of occurrence		
	State	Federal	NatureMap	EPBC			
Carnaby's Black-Cockatoo, Short-billed Black-Cockatoo					Observed flying over the site and feeding on Banksia during the field survey.		
Charadrius rubricollis	P4	Marine	Х		Unlikely		
Hooded Plover					No suitable habitat for the species. This species prefers sandy beaches, but does habit inland salt lakes and has been recorded within 10 km of the Project Site.		
Diomedea chlororhynchos	Threatened	Marine	Х		Highly Unlikely		
Yellow-nosed Albatross		Migratory			No suitable habitat for the species within the Project Site.		
Diomedea exulans	Threatened	Endangered		х	Highly Unlikely		
amsterdamensis		Marine			No suitable habitat for the species within the Project Site.		
Amsterdam Albatross		Migratory					
Diomedea exulans exulans	Threatened	Endangered	Х	х	Highly Unlikely		
Tristan Albatross		Marine			No suitable habitat for the species within the Project Site.		
		Migratory					
Diomedea exulans gibsoni	Threatened	Vulnerable		х	Highly Unlikely		
Gibson's Albatross		Marine			No suitable habitat for the species within the Project Site.		
		Migratory					

Hilltop/Emplacement Crescent Ecological assessment



Species	Status		Search		Likelihood of occurrence
	State	Federal	NatureMap	EPBC	
<i>Diomedea exulans</i> (sensu lato) Wandering Albatross	Threatened	Vulnerable Marine Migratory	x	x	Highly Unlikely No suitable habitat for the species within the Project Site.
<i>Falco peregrinus</i> Peregrine Falcon	S		X		Unlikely The species has been recorded within 10 km of the Project Site and there is some very limited habitat. The surrounding levels of development and disturbance would limit habitat values of the Project Site.
<i>Falco peregrinus</i> subsp. <i>macropus</i> Peregrine Falcon	S		x		Unlikely The species has been recorded within 10 km of the Project Site and there is some very limited habitat. The surrounding levels of development and disturbance would limit habitat values of the Project Site.
<i>Ixobrychus minutus</i> subsp. <i>dubius</i> Australian Little Bittern	P4		x		Unlikely No suitable habitat for the species within the Project Site, as it prefers terrestrial wetlands that have dense emergent vegetation. However, it has been recorded within 10 km of the Project Site.



Species	Status		Search		Likelihood of occurrence
	State	Federal	NatureMap	EPBC	
Halobaena caerulea		Vulnerable		х	Highly Unlikely
Blue Petrel		Marine			No suitable habitat for the species within the Project Site.
Leipoa ocellata	Threatened	Vulnerable		х	Highly Unlikely
Malleefowl					This species requires habitat of long un-burnt woodland and there is no suitable habitat within the Project Site or in close proximity.
Macronectes giganteus	Threatened	Endangered	х	х	Unlikely
Southern Giant-Petrel		Marine			No suitable habitat for the species within the Project Site. However, it has
		Migratory			been recorded within 10 km of the Project Site.
Macronectes halli	Threatened	Vulnerable		х	Highly Unlikely
Northern Giant-Petrel		Marine			No suitable habitat for the species within the Project Site.
		Migratory			
Numenius	P4	Marine	х		Unlikely
madagascariensis		Migratory			No suitable habitat for the species within the Project Site. However, it has
Eastern Curlew					been recorded within 10 km of the Project Site.
Phoebetria fusca	Threatened	Marine	Х		Unlikely



Species	Status		Search		Likelihood of occurrence
	State	Federal	NatureMap	EPBC	
Sooty Albatross		Migratory			No suitable habitat for the species within the Project Site. However, it has been recorded within 10 km of the Project Site.
Pterodroma mollis	Threatened	Vulnerable		Х	Highly Unlikely
Soft-plumaged Petrel		Marine			No suitable habitat for the species within the Project Site.
Rostratula australis	Threatened	Vulnerable		Х	Highly Unlikely
Australian Painted Snipe		Marine			No suitable habitat for the species within the Project Site. This species prefers
		Migratory			wetland areas.
Sternula nereis nereis	Threatened	Vulnerable		Х	Highly Unlikely
Fairy Tern (Australian)					No suitable habitat for the species. This species prefers sandy beaches, but does habit inland salt lakes.
Thalassarche carteri	Threatened	Vulnerable		х	Highly Unlikely
Indian Yellow-nosed		Marine			No suitable habitat for the species within the Project Site.
Albatross		Migratory			
Thalassarche cauta cauta	Threatened	Vulnerable		Х	Highly Unlikely
Shy Albatross, Tasmanian		Marine			No suitable habitat for the species within the Project Site.
Shy Albatross		Migratory			
Thalassarche melanophris	Threatened	Vulnerable	Х	Х	Unlikely
Black-browed Albatross		Marine			No suitable habitat for the species within the Project Site. However, it has
		Migratory			been recorded within 10 km of the Project Site.



Species Status		Search		Likelihood of occurrence	
	State	Federal	NatureMap	EPBC	
Tyto novaehollandiae subsp. novaehollandiae	P3		х		Unlikely Limited suitable habitat for the species within the Project Site, and has been
Masked Owl (southern subsp.)					recorded within 10 km of the Project Site. This species roost and nest in large tree hollows near foraging areas.
Insects					
Leioproctus contrarius	P3		х		Possible
Native Bee					This species appears to be dependent on flowers of Goodeniaceae and possibly <i>Leschenautia stenosepala</i> not present within the Project Site. However, it has been recorded within 10 km of the Project Site.
Hylaeus globuliferus	P3		х		Possible
Bee					This species is thought to favour flowers of <i>Adenanthos cygnorum</i> for feeding, and has also been recorded on <i>Banksia attenuate</i> , not present within the Project Site. However, it has been recorded within 10 km of the Project Site.
Synemon gratiosa	Threatened	Endangered	х	х	Possible
Graceful Sun Moth					Some suitable habitat, including <i>Lomandra maritima</i> and <i>Banksia</i> woodland present within the Project Site, and has been recorded within 10 km of the Project Site.
Mammals					
Dasyurus geoffroii		Vulnerable		х	Highly Unlikely



Species	Status		Search		Likelihood of occurrence
	State	Federal	NatureMap	EPBC	
Chuditch, Western Quoll					This species is locally extinct and has specific habitat requirements not present within the Project Site. The presence of feral cats would reduce the likelihood of the species.
Hydromys chrysogaster	P4		х		Unlikely
Water-rat					No suitable habitat present within the Project Site, and this species prefers habitat in the vicinity of permanent water. However, it has been recorded within 10 km of the Project Site.
Isoodon obesulus subsp.	P5		х		Unlikely
fusciventer					Limited suitable habitat present within the Project Site, however has been
Quenda					recorded within 10 km of the Project Site. The presence of feral cats would reduce the likelihood of the species.
Phascogale calura	Threatened	Endangered		х	Highly Unlikely
Red-tailed Phascogale					No suitable habitat present within the Project Site. This species prefers habitat containing rock sheoak and wandoo, with suitable hollows for nesting and shelter and a dense mid-storey canopy.
Setonix brachyurus	Threatened	Vulnerable	х	Х	Unlikely
Quokka					This species is associated with dense forests and thickets, and is highly susceptible to predation from cats (present within the Project Site). However, it has been recorded within 10 km of the Project Site.
Reptiles					
Lerista lineata	P3		х		Possible
Skink					Suitable habitat present, as this species prefers sandy coastal heath and shrubland, and it has been recorded within 10 km of the Project Site.

Hilltop/Emplacement Crescent Ecological assessment



Species	Status		Search		Likelihood of occurrence
	State	Federal	NatureMap	EPBC	
<i>Morelia spilota</i> subsp. <i>imbricata</i> Carpet Python	S		x		Possible Some limited habitat present within the Project Site, and has been recorded within 10 km of the Project Site. This species prefers Banksia woodland, eucalypt woodlands, and grasslands.
<i>Neelaps calonotos</i> Black-striped Snake	P3		X		Possible Some limited habitat, as this species tends to inhabit dunes and sand-plains vegetated with heaths and eucalypts/banksias. The species has been recorded within 10 km of the Project Site.

Hilltop/Emplacement Crescent Ecological assessment



GHD

GHD House, 239 Adelaide Tce. Perth, WA 6004 P.O. Box 3106, Perth WA 6832 T: 61 8 6222 8222 F: 61 8 6222 8555 E: permail@ghd.com.au

© GHD 2012

This document is and shall remain the property of GHD. The document may only be used for the purpose for which it was commissioned and in accordance with the Terms of Engagement for the commission. Unauthorised use of this document in any form whatsoever is prohibited.

Document Status

Rev Author	Reviewer		Approved for Issue				
No. Autror		Name	Signature	Name	Signature	Date	
0	J Kuiper M Longman L Zimmermann	A Napier	λ.,	A Napier	C. C. napri	5/7/251	

61/28212/122831